Australia - Bonaparte Gulf: WA-488-P

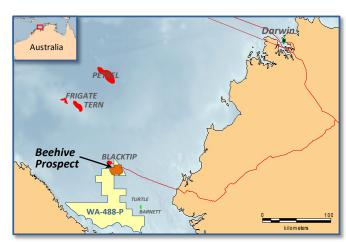


Beehive – largest undrilled prospect in Australia

Santos has conditionally exercised its option to acquire an 80% interest by fully funding the Beehive-1 well

Independent Expert McDaniel & Associates estimates Prospective Resource of up to 1.6 billion barrels of oil WA-488-P is located in the Petrel Subbasin between the producing Blacktip gas field and the undeveloped Turtle and Barnett oil discoveries and has an area of 4.074 km².

Melbana has identified the potentially giant Beehive prospect, located in 40m water depth and defined by a tight grid of high quality 2D seismic data, as one of the largest hydrocarbon prospects remaining in Australia. A 3D Seismic Survey, fully funded by French supermajor Total and Australia's Santos was completed in August 2018. Santos have conditionally exercised their option



to fund 100% of the first exploration well in WA-488-P in return for receiving an 80% participating interest in the permit. The conditions to be satisfied are Santos concluding a farmdown of part of its right to an 80% participating interest by 4 March 2020 then, subsequently, securing an extension to the current permit year (to align with rig availability). If these conditions are met, Melbana would have a fully carried 20% participating interest until completion of the first exploration well in WA-488-P.

Potentially the largest undrilled hydrocarbon prospect in Australia, the Beehive prospect is characterized by Independent Expert McDaniel & Associates as having significant prospective resources as outlined in the following table:

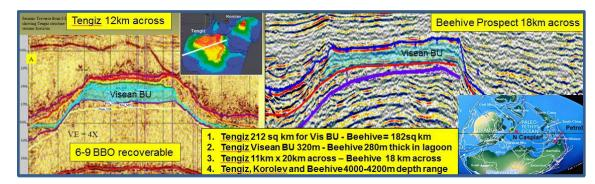
Prospective Resources¹

		Chance of	P	Prospective Resource ¹		
Objective	Type	Success	Low	Best	High	Mean
Beehive	Gas (BCF)		134	534	2,199	936
	Oil (MMbbl)		69	299	1,279	548
	TOTAL (MMboe)	20%	91	388	1,645	704

¹ Prospective Resources Cautionary Statement - The estimated quantities of petroleum that may potentially be recovered by the application of a future development project(s) relate to undiscovered accumulations. These estimates have both an associated risk of discovery and a risk of development. Future exploration appraisal and evaluation is required to determine the existence of a significant quantity of potentially moveable hydrocarbons. Prospective resources have been estimated using the Probabilistic Method. All quoted volumes taken from Independent Expert McDaniel & Associates Competent Persons Report 30 June 2018. Gas to Oil Factor: based on Mcf to BOE energy equivalence conversion of 6 to 1.

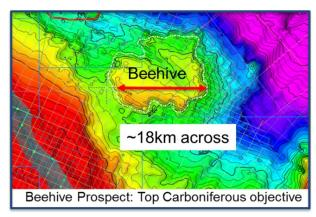
Beehive Technical Overview

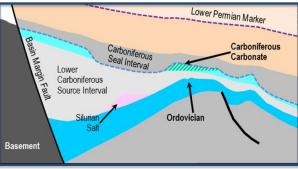
Multi-billion barrel Tengiz analog



The Beehive prospect is a Carboniferous age 180km² isolated carbonate build up with 400m of mapped vertical relief, analogous to the giant Tengiz field in the Caspian Basin. It is located in 40m water depth suitable for a jack up rig, within ~75km of shore and developable by either FPSO or pipeline to existing infrastructure. This play type is new and undrilled in the Bonaparte Basin with no wells having been drilled to this depth in the basin.

Beehive is analogous to the giant Tengiz field in the Caspian basin, which is also a Carboniferous isolated carbonate build up. The carbonate reservoir is also interpreted to be the same age as the 2011 Ungani-1 oil discovery in the Canning basin, which tested at 1,600 bopd demonstrating a high quality reservoir. Beehive is a much larger build up than Ungani and has excellent access to the Lower Carboniferous source rock in adjacent depocentres. This play setting is undrilled in the Petrel Basin.






In 2017, Melbana undertook a reprocessing and inversion study of selected seismic lines across the Beehive Prospect with very encouraging results. The seismic inversion results combined with the results of the reprocessing have enhanced the understanding of the Beehive reservoir and seal units.

3 D Survey completed mid-2018

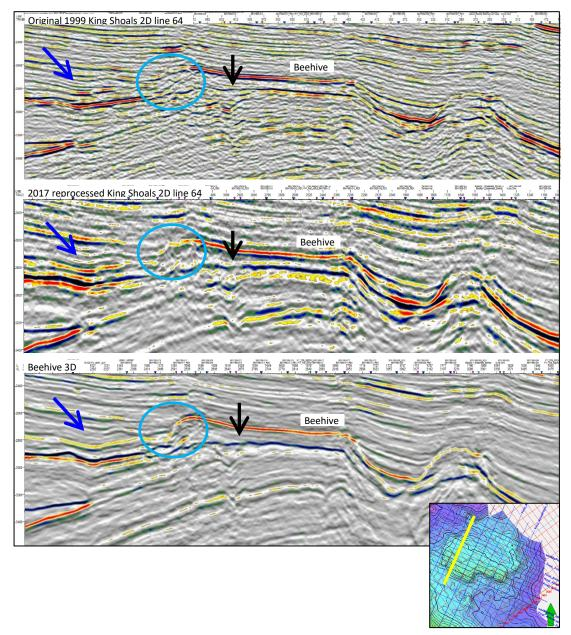
Beehive 3D Seismic Survey

The Beehive 3D Seismic Survey, which commenced on 24 July 2018 and was completed on 14 August 2018, provided modern 3D imaging of the Beehive Prospect further de-risking of the prospect and facilitating consideration of a preferred location for the Beehive-1 exploration well.

During the planning of the Beehive 3D Seismic Survey, a new lead was identified and the survey area was extended by



~100km² (~16%) to provide coverage over the newly identified lead (Egret) that is partially within the boundary of WA-488-P. The extension of the survey area is within the approved scope and operational envelope of the Beehive 3D Seismic Survey. The Beehive 3D Seismic Survey, including the extension over the Egret lead was fully funded by Santos and Total.



Improved Data quality with the Beehive 3D Work Program

Permit Year	End Date	Minimum Work Requirements	Estimated Expenditure (indicative only)
2	21 Sep 2018	Geological and Geophysical Studies	A\$200,000
		Survey Data Proprietary Processing	A\$300,000
		150km 2D Broadband Reprocessing	A\$150,000
		and Seismic Inversion	
		330km 2D Broadband Seismic	A\$250,000
		Reprocessing, Seismic Stratigraphic	·
		Interpretation and Analogue Field Study	
3	21 Dec 2020	One Exploration Well	A\$20,000,000
4	21 Sep 2020	400km ² New 3D Seismic Survey (2018	A\$5,000,000
	•	3D Survey credited against this)	
5	21 Sep 2021	Geological and Geophysical Studies	A\$200,000
6	21 Sep 2022	One Exploration Well	A\$20,000,000

Contact: Tel: +61 3 8625 6000 Email: admin@melbana.com